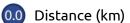
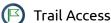


Casque Isles 3 - Voyageur Trail



Access

Caution



Trail Map

Water Crossing



Intersection

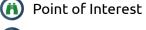




Parking









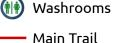
Campsite



Red Chairs



Sign-in Book















you trek on the shore of Lake Superior. The main trail is marked with blue markers and access and side trails are marked with white markers. Voyageur Trail members can access detailed map and GPX track products that contain information such as parking details, elevation

All outdoor activities involve some degree of risk. Please, remember that your safety is your personal responsibility; be well

prepared for your chosen activity and route. This is a wilderness

The Casque Isles Trail is 54 km in length, connecting the communities of Rossport, Schreiber and Terrace Bay together.

There are incredible vistas from the heights and portions where

recreational trail that you use at your own risk.

profiles, trail lengths, descriptive information for all points of interest, and photos. Please adhere to the Trail Users' Code. Visit www.voyageurtrail.ca for more information.

© OpenStreetMap contributors, contains information licensed under the Open Government Licence – Canada and Open Government Licence – Ontario.